

Changes in land cover in coastal erosion hotspots in the southern Caribbean of Costa Rica during the period 2005-2017

Cambios en la cobertura de la tierra en los puntos calientes de erosión costera en el caribe sur de Costa Rica, durante el periodo 2005 – 2017

Mudanças na cobertura terrestre nos pontos quentes de erosão costeira no Sul do caribe da Costa Rica, no período entre 2005 e 2017

Luis Sandoval-Murillo¹ • Gustavo Barrantes-Castillo¹

Received: Jan/27/2020 • Accepted: Sep/6/2020 • Published: Jul/31/2021

Abstract

Studies conducted in recent years have warned us about the effects generated by changes in the coastline along the Southern Costa Rican Caribbean coast. The objective of this research is to evaluate this effect on land cover along the southern Costa Rican Caribbean coast. The methodology used consisted of surveying and comparing land cover from 2005 and 2016 (with field verification for 2017) along a 200 m wide coastal strip based on large-scale aerial photographs using ArcGis Map Algebra. In addition, covers affected by coastal erosion during the 2005-2010 and 2010-2016 periods are established by overlapping them with 2005 land covers, which helped identify the areas that changed from a beach to another type of use in the Cienequita-Airport, Westfalia, Bananito, Cahuita-Puerto Vargas, Manzanillo, and Sixaola sectors. Results obtained indicate that, in the Cienequita-Airport, Westfalia, Bananito, Manzanillo, and Sixaola segments, the main cover change was from beach to sea, with readjustments in other types of cover, while in Cahuita-Puerto Vargas the main change was from forest to ocean. In the Cienequita-Airport segment, urban cover increased, which raises the risk of coastal erosion and public goods exposure. It is concluded that the effects of coastal erosion that occurred in critical points along the southern Caribbean have changed land cover. Beaches, grass, and coastal vegetation are the most affected since they are changed by sea surfaces, except for Cahuita National Park, where the ocean is eroding high- and low-density forests.

Keywords: Land cover; coastal erosion; coastline; South Caribbean; Costa Rica.

Resumen

Investigaciones realizadas en los últimos años han advertido sobre los efectos que generan los cambios en línea de costa sobre el espacio costero en el caribe sur de Costa Rica. El objetivo de la presente investigación es evaluar este efecto sobre las coberturas de la tierra en la costa del caribe sur de Costa Rica. La metodología empleada consiste en el levantamiento y comparación de las coberturas de la tierra en los años 2005 y 2016 (con verificación en campo para el año 2017) en una franja costera de 200 m de ancho a partir de fotografías aéreas de gran escala por medio de algebra de mapas en ArcGis. Adicionalmente se establecen las coberturas afectadas por erosión costera determinada para los años 2005-2010 y 2010-2016, por medio de superposición de estas con las coberturas de la tierra del año 2005, permitiendo identificar qué áreas pasaron de ser playa a otro tipo de uso en los sectores de Cienequita -Aeropuerto, Westfalia, Bananito, Cahuita- Puerto Vargas, Manzanillo y Sixaola. Los resultados obtenidos indican que en los segmentos Cieneguita-Aeropuerto, Westfalia, Bananito, Manzanillo y Sixaola- el principal cambio en las coberturas fue de playa por mar, con reajustes en otros tipos de coberturas, mientras que en Cahuita - Puerto Vargas el principal cambio fue de bosque a mar. En el segmento Cienequita-Aeropuerto se presenta un aumento en la cobertura urbana, que eleva el riesgo por erosión costera, además de un aumento en la exposición de bienes de índole público. Se concluye que los efectos de la erosión costera ocurrida en puntos críticos en el Caribe Sur han inducido a cambios en las coberturas de la tierra, en su mayoría las playas, pasto y vegetación costera son los más afectados al ser cambiados por superficies ocupadas por el mar, con excepción del Parque Nacional Cahuita donde de bosque de alta y baja densidad está retrocediendo frente al mar.

Palabras clave: Cobertura de la tierra; Erosión costera; Línea de costa; Caribe sur; Costa Rica

Resumo

Pesquisas realizadas nos últimos anos advertiram sobre os efeitos geradores de mudanças na linha costeira sobre o espaço costeiro no Sul do caribe da Costa Rica. A presente pesquisa tem como objetivo avaliar este efeito sobre as coberturas terrestres na costa Sul do caribe deste país. A metodologia empregada consiste no levantamento e na comparação da cobertura terrestre em 2005 e 2016 (com verificação no terreno para o ano de 2017) em uma faixa costeira de 200 m de largura a partir de fotografías aéreas de grande escala mediante a álgebra de mapas em ArcGis. Adicionalmente, são estabelecidas as coberturas afetadas pela erosão costeira determinada para os anos 2005-2010 e 2010-2016, por meio de sua sobreposição com as coberturas terrestre de 2005, permitindo identificar quais áreas passaram de ser praia a outro tipo de uso nos setores de Cienequita-Aeroporto, Westfalia, Bananito, Cahuita- Puerto Vargas, Manzanillo e Sixaola. Os resultados obtidos indicam que nos segmentos Cieneguita-Aeroporto, Westfalia, Bananito, Manzanillo e Sixaola- a principal mudança na cobertura terrestre foi de praia a mar, com reajustes em outros tipos de coberturas, enquanto em Cahuita - Puerto Vargas, a principal mudança foi de floresta a mar. No segmento Cieneguita-Aeroporto apresenta um aumento na cobertura urbana, que eleva o risco por erosão costeira, além de um aumento na exposição de bens de índole público. Conclui-se que os efeitos da erosão costeira verificada em pontos críticos no Sul do caribe levaram a mudanças nas coberturas terrestres e, em maior parte, as praias, o pasto e a vegetação costeira são os mais afetados, sendo modificadas por superfícies ocupadas pelo mar, exceto o Parque Nacional Cahuita onde o bosque de alta e baixa densidade está retrocedendo em frente ao mar.

Palavras-chave: cobertura terrestre; erosão costeira; linha costeira; Sul do caribe; Costa Rica

INTRODUCTION

Coastal zones are areas with widely varying socio-natural dynamics, where the characterization of land cover and its transformations over time give us information about the socioeconomic activities that take place in these spaces (Rujoiu-Mare & Mihai, 2016) as well as about the environmental problems they present. It is important to establish the difference between land cover and land use because, according to Mather (1986) and Pineda and Principi (2019), these terms are commonly confused. Land cover refers to the physical description of the surface of the earth, which includes vegetation, areas without vegetation and human zones; land use, for its part, refers to the characterization of current human activities, focusing on socioeconomic factors that modify, manage, preserve and use different types of land cover (Ramírez, 2001; Richters, 1995).

This distinction makes it possible to establish spatial relationships in different areas between the use and exploitation of coastal areas and natural transformations of the environment, which is the subject of the present study, which investigates land cover and its changes in coastal erosion hot spots in the southern Caribbean of Costa Rica. Information on the relationship between land cover and coastal erosive processes makes it possible to establish the degree of impacts on human activities associated with the dynamics of changes in land cover. These processes involve both natural and social interactions, with social factors generating more accelerated modifications over time, changing slightly transformed environments into more artificial spaces.

Coastal zones or littoral areas are a strip resulting from the interaction between nature and human activities influenced by the sea (Barragan, 2003). These areas can be broken down into biophysical, socioeconomic and legal-administrative subsystems, and present a series of particular problems. From a biophysical perspective, changes in the shoreline cause problems including loss of sediments from beaches, salinization of coastal wetlands, death of coastal vegetation, and sedimentation of seagrasses and reefs. In the socioeconomic subsystem, changes in the coastline can affect residential use, increase sedimentation in ports, modify fishing and tourist activities and transform the coastal landscape, among other effects. In terms of the legal-administrative subsystem, it is necessary to consider the content of Costa Rica's Law 6043 on the Maritime Terrestrial Zone, which establishes static limits to an area that is undergoing strong transformations, such as, retreating beaches, which can lead to legal uncertainty about the granting of concessions in restricted areas. The southern Caribbean coastal area of Costa Rica has great natural wealth, including lagoons, estuaries, mangroves and coral reefs; likewise, coastal land has been occupied by ports, berths, and coastal communities, used for fishing and associated tourist services, and has many natural and cultural resources; however, these areas are also often characterized by significant lags in development and poverty. This particular combination of characteristics is the reason why the coastal area was selected as the subject of the present study.

Together, factors such as the relative rise in mean sea level related to climate change and local geodynamics (uplift or subsidence of the land), as well as other causes more directly related to human actions, such as the filling of coastlines, construction of infrastructure along the coast, changes in drainage basins, and the construction of dams can alter the sediment balance necessary to maintain beaches (Posada & Henao, 2008), leading to the erosion of sandy beaches.

Changes in land cover are the result of a synergy between multiple endogenous and exogenous factors interacting at different levels, and are related to environmental, economic, population and public policy changes (Nene Preciado, González Sansón, Mendoza Cantú, & Silva Bátiz, 2017). In the specific case of coastal areas. the interaction of natural and social components make this one of the most fragile environments in the terrestrial habitat, where important transformations take place due to growth in road construction, residential infrastructure, and production systems which promote coastal erosion processes. According to Silva et al., (2014), coastal erosion is not a general problem in Latin America, but is widespread and may have serious effects in certain locations, affecting infrastructure in areas where natural uses previously predominated.

These conditions are reflected in coastal areas, which are subject to continuous increases in human activities that generate greater pressures and needs for places to locate infrastructure, in some cases in unsuitable areas. According to Merlotto and Bértola (2008), as changes and alteration in the natural environment take place, the absorption capacity of the natural environment is reduced and pre-existing balances are altered. Identification of the processes of changes in land cover over time can be linked to the processes of coastal erosion. These processes

affect each other; on the one hand, promoting changes in land cover and, on the other hand, upsetting the balance of sediments on sandy beaches.

In the case of the Costa Rican southern Caribbean coast, Lizano (2013) reports erosion processes on beaches in protected areas and coastal tourist sites, which strongly affect the Cahuita National Park, with land previously covered by forest being occupied by beaches or the sea (La Nación, 2010). This research is based on the work carried out by Barrantes, Arozarena, Sandoval and Valverde (2020), which reported the existence of 11 coastal erosion hot spots (coastal sites where accelerated erosion rates are registered) in the southern Caribbean. The present research aims to characterize land cover in these sites and its changes on the coast, to better understand the link between these two processes during the 2005-2017 period.

METHODOLOGY

Study area

Costa Rica is a Central American country with coasts on the Pacific Ocean and the Caribbean Sea. The Caribbean coast has an approximate extension of 220 km, only one-fifth the length of the Pacific coast (Vargas, 2006), due, on one hand, to the borders established with Nicaragua to the north and Panama to the south, as well as a straighter coast on the Caribbean side. The study area is located in the province of Limón, running from the city of Limón (to the south of the city's urban center) to the mouth of the Sixaola River (on the border with Panama). It is located between the following geographical coordinates: -83.034864 W, -82.564229 W, 9.993417 N and 9.570096 N (Figure 1),

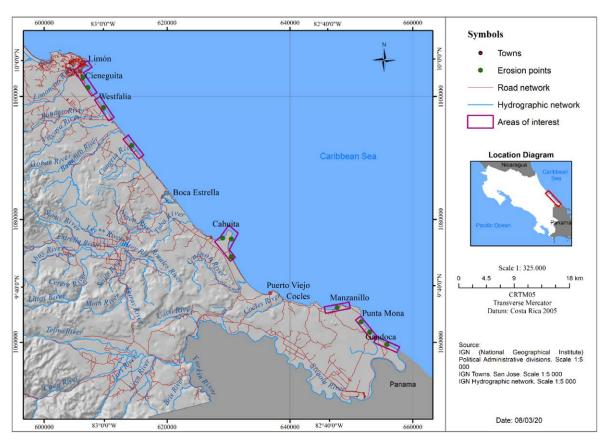


Figure 1. *Location of the study area.* Generated during the investigation.

and covers the coastline of the districts of Limón, Matina, Valle de la Estrella, Cahuita and Sixaola. It is important to highlight the presence of protected areas in this region, such as the Cahuita National Park, the Gandoca-Manzanillo Wildlife Refuge, and the Keköldi Indigenous People's Reserve, as well as the presence of the mouths of important rivers such as the Banano, Estrella and Sixaola.

The study area encompasses a 200 m wide strip along the coastline, which roughly coincides with the restricted area established in Law 6043 on the Maritime Terrestrial Zone defined as: "a two hundred meters wide strip along the entire Caribbean and Pacific coastlines of the Republic, whatever

their nature, measured horizontally from the high tide line."

The climate on the Caribbean coast does not have a defined dry season, but rather two periods in which rainfall decreases, the first from February to March and the second between September and October (IMN, 2017). Herrera (1986) classifies the southern Caribbean climate as hot humid with a short dry season.

Methodological process

To define the area to be studied, the critical points for coastal erosion identified in the southern Caribbean of Costa Rica during the 2005-2016 period were used as a reference (Barrantes *et al.*, 2020).

According to these authors, the critical sites are: a) Cieneguita, b) Airport, c) Wesfalia, d) Cahuita, e) Puerto Vargas, f) Manzanillo and g) Sixaola (Figure 1). For the generation of land cover layers in shapefile format, two sources of information were used: A mosaic of orthophotos for the year 2005 at a scale of 1: 5 000, with a spatial resolution of 0.5 m (from the BID-Cadastre project), and orthophotos for the year 2016 at a scale of 1: 1 000, with spatial resolution of 0.1 m, that belong to the National Emergencies Commission (CNE). The information provided had already undergone orthorectification, so the present study focused on the stages of photointerpretation, digitization through ArcGis software and field verification in December 2017. The land cover categories

defined from the orthophotos are presented and defined in Table 1.

Since the purpose of this research is to characterize changes in land cover in relation to the erosive processes that were recorded, a work area of 200 m from the coast-line inland was defined, for the purpose of temporal comparisons. For the purpose of generalizations, the coverage classes were grouped into two categories: Natural (N) and Non-natural (NN).

Photointerpretation and digitization of the land cover categories were carried out using ArcGIS software, with the attribute table structured in terms of fields for use and hectares for 2005 and 2017. These data facilitated the creation of maps to numerically calculate surfaces for each year.

Table 1. *Definition of land cover categories.*

General categories	Characterization				
High density forest	Forest ecosystems characterized by an abundant canopy that limits				
(Natural)	light penetration in the herbaceous and shrub stratum, which show only a limited presence of anthropic activity, are identified in the images as areas with high canopy density.				
Low density forest	Forests that show strong human intervention, followed by natural				
(Natural)	regeneration processes after the primary forest has been totally or selectively eliminated by anthropic activities or natural events.				
Regenerating forest	Areas in the process of natural regeneration after the primary forest				
(Natural)	has been totally or selectively eliminated by anthropic activities or natural events.				
Coastal vegetation	Vegetation typical of the transition zone between an aquatic environ-				
(Natural)	ment and a terrestrial environment.				
Flooded vegetation	Occurs in flat places where soils are saturated for several months of				
(Natural)	the year due to high rainfall.				
Body of water	Surface covered by water both naturally and artificially.				
(Natural)					
Pasture	Partial removal (less than 50%) of trees and replacement by grass due				
(Not natural)	to anthropic activities, especially extensive cattle ranching.				
Crops (Not natural)	Areas with agricultural activities that can be permanent or seasonal.				
Urban - dispersed infrastructure	Characterized by urban-residential occupation, accompanied by insti-				
(not natural)	tutional, industrial, commercial and recreational public services such				
	as plazas, as well as the presence of spatially dispersed residences.				
Beach (Natural)	Area of accumulation of sand and other sediments in seas, rivers and				
	lakes, with a flat surface or with a slight slope.				
Sea (Natural)	Mass of salty water that covers part of the earth's surface.				

Source: Adapted from Morera and Sandoval (2013).

Table 2. *Land cover change matrix*

Categories	Year 2016	C 1	C 2	C 3	C 4	C 5	C 6	C 7	C 8
Year 2005	Weight	100	200	300	400	500	600	700	800
C 1	1	101	201	301	401	501	601	701	801
C 2	2	102	202	302	402	502	602	702	802
C 3	3	103	203	303	403	503	603	703	803
C 4	4	104	204	304	404	504	604	704	804
C 5	5	105	205	305	405	505	605	705	805
C 6	6	106	206	306	406	506	606	706	806
C 7	7	107	207	307	407	507	607	707	807
C 8	8	108	208	308	408	508	608	708	808

No change Changes

Abbreviations

C 1 = Flooded vegetation

C 2 = Coastal vegetation

C 3 = Low density forest

C 4 = Beach

Note: Generated during the investigation.

Changes in land cover between 2005 and 2017 were represented based on the assignment of weights or codes (Table 2), which allowed their differentiation and facilitated recording the changes that occurred through time. For example: a category for the use of flooded vegetation for the year 2005 was assigned a value of 1 and a value of 600 was assigned to the category of use of pasture for the year 2017. When a change of use occurred involving these two categories, an algebraic sum of maps was calculated (adding the tables of both layers), and the result was 601 (Table 2), which indicates that an area was previously categorized as flooded vegetation, but later became covered with grass.

C5 = Body of water

C 6 = Pasture

C 7= Crops

C 8 = Residential infrastructure

RESULTS

Land cover in the southern Caribbean of Costa Rica 2005 – 2017

Cieneguita-Airport Sector

In the Cieneguita-Airport sector, natural cover in 2005 consisted of: low density forest (21 ha), coastal vegetation (2.41 ha), body of water (1.45 ha), sea (0.18 ha) and beach (16.25 ha). An analysis shows significant changes in the surface areas of the beach and sea categories, with total beach area decreasing by 1.84 ha and the total area of the sea increasing by 1.76 ha. From these data it is possible to conclude that most of the beach loss is related to an advance of the sea towards land (Figure 3 and Graph 1).

In 2005, there was 117 ha (74%) of land classified as "not natural," where human activities were include; the total area of not natural land had increased by 0.29 ha in the year 2017, an increase related

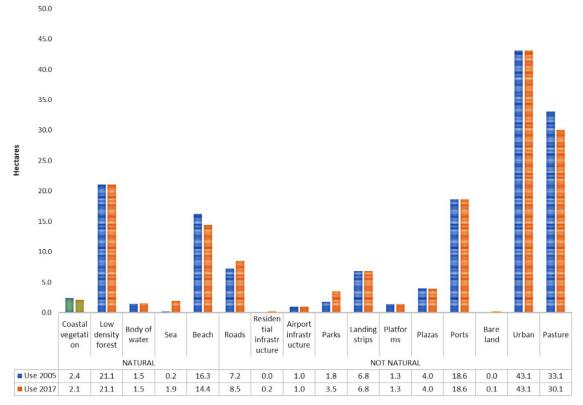
to recreational spaces such as parks and courts (1.72 ha), residences (0.17 ha) and roads (1.3 ha) on land previously occupied by beaches. This change in land cover was the result of an attempt to reactivate the area economically, with an investment of around 2 million dollars for the construction of a boulevard, small plazas, a bicycle lane, playing fields and areas for children's games by the central government (Mora, 2015). However, these works, as well as houses facing the sea, were being affected by severe waves just one year after their inauguration (Bosque, 2016a).

From the data provided by Barrantes *et al.* (2020) it is estimated that the erosion rate in this sector for the 2005 – 2016 period was 0.39 ha / year, which is reflected in the data presented here and in the construction

of mitigation measures to protect the exposed works (Figure 2), as well as the placement of a stone dam to protect the Cieneguita bike path.

Westfalia sector

The sector of Westfalia has an area of 96 ha; 69 ha (70%) of this area had natural cover in the year 2005 which increased to 74 ha (77%) for the year 2017. The natural categories that had decreased in area in 2017 were low density forest (by 1.3 ha), flooded vegetation (by 0.5 ha) and especially beaches (by 7 ha) (Graph 2); on the other hand, coastal vegetation (by 0.1 ha), regenerating forest (by 2.6 ha), bodies of water (by 3.2 ha) and the sea (by 7.7 ha) increased in area. In this sector, the beach seems once again to be



Graph 1. *Cieneguita–Airport Sector: Land cover 2005 – 2017 period. Source:* Prepared by the authors based on land cover data 2005 - 2017, generated during the investigation.



being replaced mainly by the sea (5.7 ha), but several other types of land cover also increased in total area, including regenerating forest (2.6 ha), coastal vegetation (0.04 ha), bare land 0.07 (ha) and pasture (0.04 ha).

In the case of non-natural types of land cover, there was an increase in permanent crops, going from 1.6 ha (2005) to 2.7 ha in the year 2017, while residential infrastructure, which covered an area of 1.9 ha in the year 2005 and 2.8 ha in the year

2017. However, it is important to highlight the pasture reduction by 6.7 ha during the study period, which primarily changed to the sea



Figure 2. *Airport Sector: Installation of gabions.* Taken in the field on December 6, 2017.

(figure 4). This retreat of pastures and beaches is in accordance with what was reported by Barrantes *et al.* (2018); from their data, the

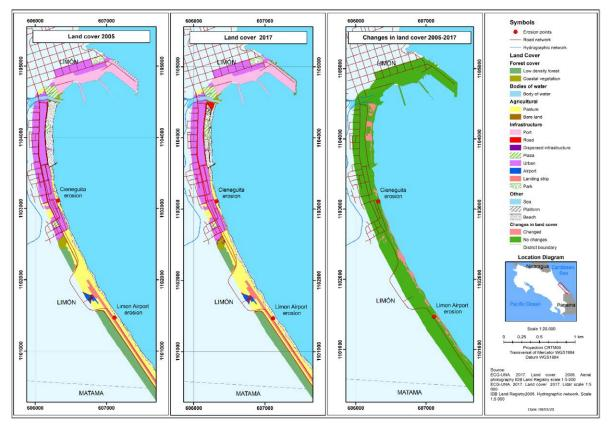
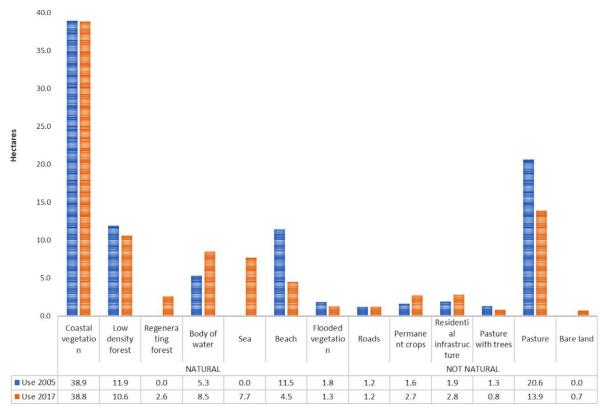


Figure 3. *Cieneguita-Airport Sector: Land cover and changes during the 2005 – 2017 period.* Generated during the investigation.





Gráfica 2. Sector Westfalia: Cobertura de la tierra periodo 2005 – 2017 Nota: Elaboración propia a partir de la cobertura de la tierra año 2005 - 2017, generado en la investigación.

erosion rate in the sector is estimated at 0.56 ha / year, higher than in the case of Cieneguita-Aeropuerto, which according to these same authors is due to the migration of the mouth of the Banano River during the study period.

Bananito sector

For natural land cover in the Bananito sector in the year 2005, coastal vegetation cover predominated with a total area of 49.8 ha, followed by low-density forest (16.3 ha), and beaches with 13 ha (Graph 3). All natural surfaces showed a reduction during the study period except for low-density forest, which increased from 16.3 ha in 2005 to 22.5 ha in 2017, with the increase occurring mainly behind the coastal road (towards the land) (Figure 6).

In the case of the beach category, its area decreased by 5% (5 ha), a change which was associated with the dynamics of the mouth of the Bananito River. With regard to anthropic activities, there was a slight increase in residential infrastructure, from 0.3 ha in 2005 to 0.6 ha in 2017, while the area covered by road infrastructure remained constant (Graph 3).

According to Barrantes et al. (2020), changes in the mouth of the Banano River are important in this sector, since the direction of coastal currents in the Caribbean (Lizano, 2018) caused erosion of the left bank of the river mouth and accumulation of sediments on the right bank, leading to the reinforcement of the road to prevent its destruction. As a result of these changes, coastal vegetation, bare



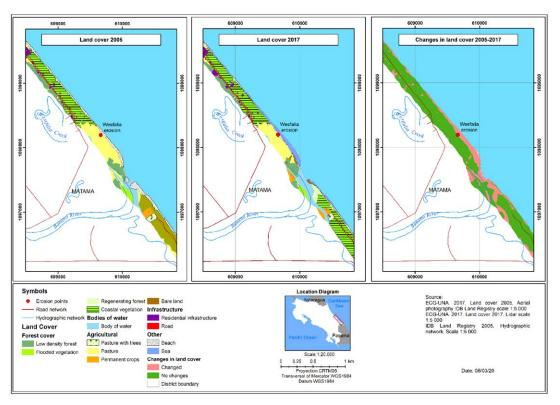
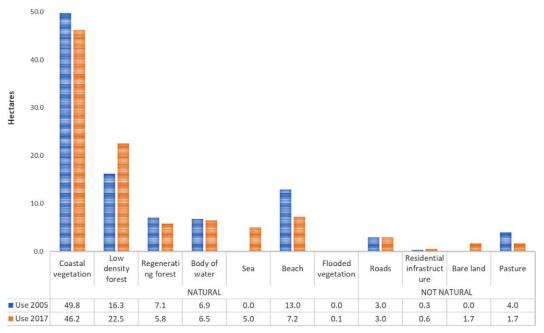
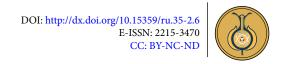


Figure 4. *Westfalia Sector: Land cover and changes during the 2005 – 2017 period.* Generated during the investigation.



Graph 3. Bananito Sector: Land cover during the 2005 – 2017 period.

Source: Prepared by the authors based on land cover data during the 2005 – 2017 period. generated during the investigation.



land and beaches decreased in area as the area covered by sea increased (Figure 6). However, beaches also decreased in area as a result of increases in the coastal vegetation that grows on the sandy bar north of the river mouth (Figure 5).

Cahuita Sector-Puerto Vargas

Land cover for the Cahuita-Puerto Vargas sector is characterized by the predominance of natural cover throughout the study area. As can be seen in Graph 4, the area covered by high-density forest decreased by 1.4 ha during the study period, while the area covered by low-density forest




Figure 5. Changes in land cover according to aerial photography 2005 - 2016. Made from a mosaic of orthophotos from 2005 at a scale of 1: 5 000, with a spatial resolution of 0.5 meters (from the National Registry), 2) Orthophotos from 2016 at 1: 1 000 scale, with a spatial resolution of 0.1 m (property of the National Emergency Commission (CNE)).



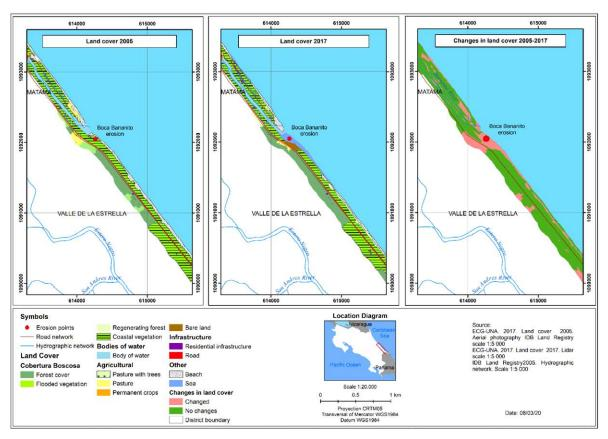


Figure 6. *Bananito Sector: Land cover and changes during the 2005 – 2017 period.* Generated during the investigation.

decreased by 0.5 ha. Most of the decrease in high-density forest is due to increases in the area covered by the sea, showing an accelerated retreat of the shoreline in this sector (Barrantes et al., 2018) (Figure 7). On the other hand, there was a slight increase in the area occupied by beaches (in 0.1 ha) which, according to Barrantes et al. (2018) is the result of the accretion (growth of beaches and other forms of coastal accumulation) of a small segment of beach located to the northeast of the point of greatest erosion (Figure 8).



Figure 7. Cahuita-Puerto Vargas Sector: Forest cover affected by coastal erosion.

Taken in the field on December 6, 2017.

As can be seen in Graph 4, the area of residential infrastructure increased slightly, going from 0.084 ha to 0.129 ha. It is important to emphasize the impact of severe waves on infrastructure, which led the park administration to relocate its house and office, as can be seen in the remains left where the old building was located; likewise, sections of the trail within the park disappeared, which led to its relocation (Soto, 2014). According to the data presented by Barrantes *et al.* (2020), the average erosion rate in the sector is estimated to be 0.46 ha / year, a figure that is considered intense.

Manzanillo sector

The distribution of land cover in Manzanillo shows a predominance of

natural cover: 85.6 ha in the year 2005 and 86.4 ha in the year 2017. As shown in Graph 5, there was a significant increase in the area occupied by the sea at the expense of areas of low-density forest (0.08 ha), areas of natural regeneration (0.04 ha), and, most notably, beaches (4.2 ha). The area covered by beaches shows a significant decrease between 2005 and 2017, going from 5.8 ha to 1.5 ha, as the area covered by the sea increased substantially (4.1 ha), and the area covered by coastal vegetation increased slightly (0.29 ha) (Figure 9). An average erosion rate for this sector of 0.12 ha / year was estimated based on the data presented by (Barrantes et al. 2020), which is considered to be mild, due to the size of the sector.

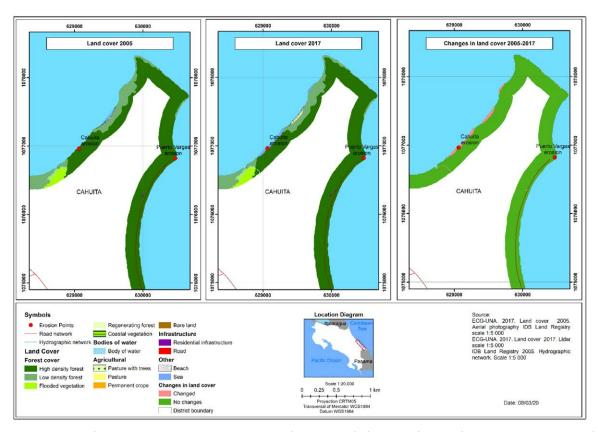
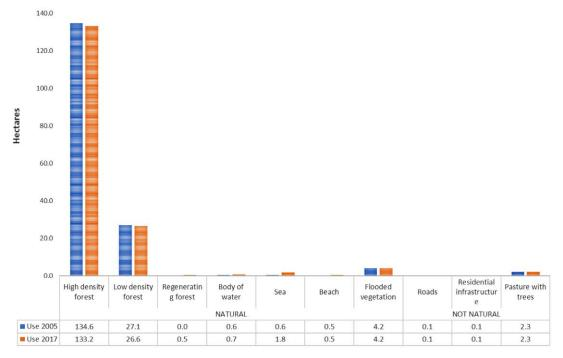
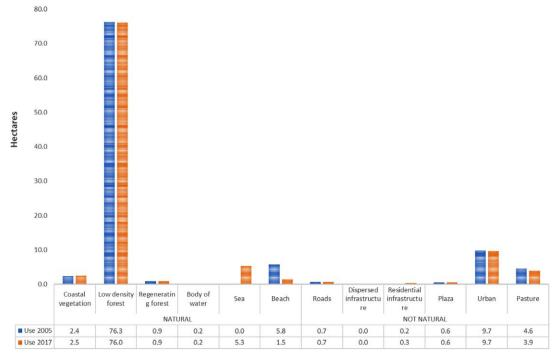


Figure 8. *Cahuita-Puerto Vargas Sector: Land cover and changes during the 2005 – 2017 period.* Generated during the investigation.





Graph 4. Cahuita-Puerto Vargas Sector: Land cover during the 2005 – 2017 period. Source: Prepared by the authors based on land cover data during the 2005 – 2017 period, generated during the investigation.



Graph 5. *Manzanillo Sector: Land cover during the 2005 - 2017 period. Source: Prepared by the authors based on land cover data during the 2005 - 2017 period, generated during the investigation.*

In the case of anthropic coverage, a slight increase in residential infrastructure was observed, from 0.2 ha in the year 2005 to 0.3 ha for the year 2017, together with a reduction in the area covered by pasture which was 4.6 ha in 2005 and 3.9 ha in 2017 (Graph 6), which contributed to the increase in area covered by low-density forest and residential infrastructure.

Sixaola sector

Barrantes et al. (2020) identified three hot spots of erosion in Gandoca, one of them near the mouth of the Sixaola river. When comparing changes in land cover, there is evidence of a marked decrease

of the area covered by beaches between 2005 and 2017, to 6.9 ha (Graph 6). This reduction in the surface is associated with an increase in the area of the covers such as sea (5.2 ha) and low-density forest (3.8 ha) (Figure 10). The rest of the covers showed little change.

It is important to note that a significant part of the loss of beach cover is related to the disappearance of the accumulated sand bank on the Costa Rican bank of the Sixaola River. This bank is possibly composed of beach ridges characteristic of a previous process of progradation (growth towards the sea of a delta or coastal plain) of this important river system.

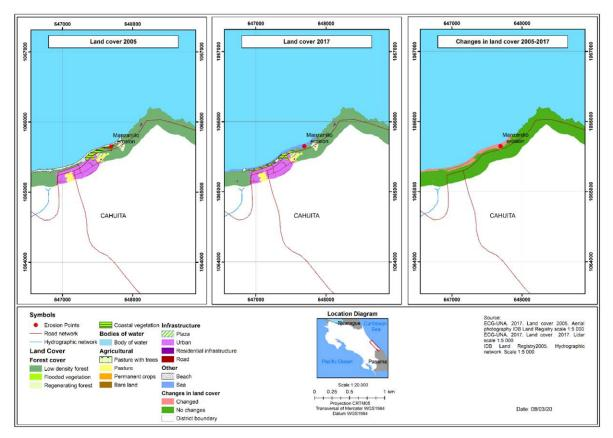
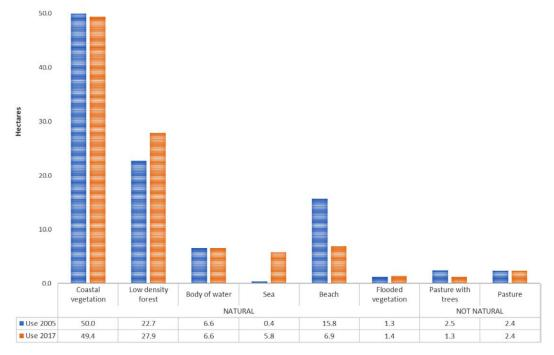


Figure 9. *Manzanillo Sector: Land cover and changes during the 2005 – 2017 period.* Generated during the investigation.





Graph 6. Sixaola Sector: Land cover during the 2005 – 2017 period. Source: Prepared by the authors based on land cover data during the 2005 – 2017 period, generated during the investigation.

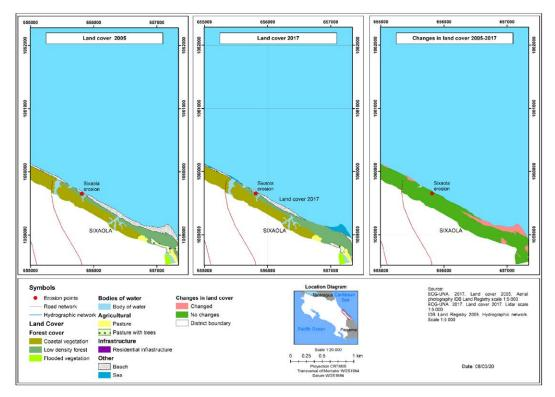


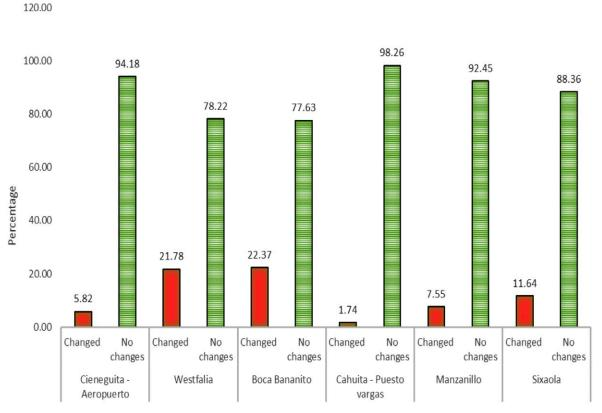
Figure 10. *Sixaola Sector: Land cover and changes during the 2005 – 2017 period.* Generated during the investigation.

DISCUSSION OF RESULTS

In general terms, based on the analvsis carried out in each sector (Graph 7), it is clear that the largest changes in land cover occur at the mouth of the Bananito River and in Westfalia. When comparing the 2005 land cover map with the areas eroded between 2005-2016, reported by Barrantes et al. (2020), it was found that areas in the Bananito sector, surfaces mainly associated with coastal vegetation (3.49 ha), beaches (0.99 ha) (which formed part of sand bars) and grass (0.01 ha) and residential infrastructure (0.03 ha) were lost (Graph 8), while in Westfalia mainly coastal vegetation (2.65 ha), grass (2.97 ha), forest (0.95 ha) and beach (0.26 ha) were lost.

In second place, images suggest that the Sixaola sector experienced a change in morphodynamic behavior from progradation to erosion of the sand banks that are located on the sides of the river mouth, and increases between 2005 - 2017 in areas covered by the sea, resulting in a reduction of beaches by 2.29 ha, coastal vegetation by 1.92 ha and low-density forest by 3.09 ha (Graph 8). When comparing areas that were affected by erosion processes between 2005 and 2016, there is evidence of a greater impact on the natural covers that are part of the pioneer vegetation that populates these environments.

Next, Manzanillo is protected from the direct impact of waves by the presence of a reef, but there was a significant loss of beach in a small sector. As shown in Graph



Graph 7. Changes in land cover by erosion sectors South Caribbean, period 2005-2017. Source: Prepared by the authors based on land cover data during the 2005 – 2017 period. Generated during the investigation.



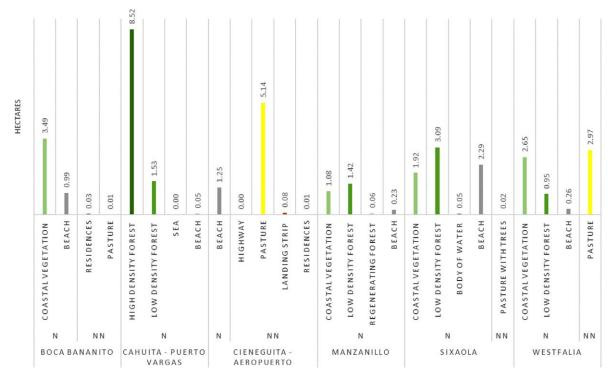
8, 0.23 ha of beach was lost to erosion between 2005 and 2016, which also affected 1.08 ha of coastal vegetation and 1.42 ha of low-density forest.

In the penultimate position is the Cieneguita-Airport sector. According to Barrantes et al. (2018), the most likely cause of changes in land cover in this sector is the existence of a breakwater located in Cieneguita beach that retains sediments from the Limoncito river. In this sector, decreases natural covers such as beaches (0.05 ha) have occurred. In addition, when comparing the land cover in 2005 with the coastal erosion that occurred between 2005 and 2016, a direct impact on decreases in the areas of cover types such as residences (0.01 ha). runway (0.08 ha) and pastures (5.14 ha) can be detected. According to Bosque (2016b), the community was affected by a landward

advance of the sea over beaches of between 30 and 60 meters between 2014 and 2015. These facts highlight the level of risk of the infrastructure developed in this sector in the face of coastal erosion that removes the sand from its foundations and, on occasions, floods the new boulevard (Arguedas, 2017) due to severe waves or extraordinary tides.

Finally, Cahuita shows the least change during the period studied, although it is pronounced in small forested areas which recede in front of the sea, which can be seen by comparing the land cover for the year 2005 with the study by Barrantes *et al.* (2020) on critical beaches in terms of coastal erosion in 2005 and 2016, in which the main coverage affected by these processes was found to be forest, which lost 8.52 ha.

In Manzanillo, the areas with the greatest decreases in area are protected



Graph 8. Land cover in 2005 affected by erosion between 2005 and 2016. Note: N: Natural; NN: Not natural. Prepared by the authors based on other mosaics from 2005 and 2016, updated with field work in 2017.

from direct waves by a reef (Barrantes et. al., 2018). However, according to the newspaper article by Soto (2014), in the last 15 years the Cahuita National Park lost 20 meters of beach due to coastal erosion, a situation that directly affects species such as turtles (Baula, Verde and Carey) which find less space for egg laying, and decreases camping space for tourists due to the retreat and decrease in the width of the beaches.

The above findings are consistent with those of Luijendijk et al. (2018) who analyzed erosion of sandy beaches around the world and found that most sandy coastlines in protected areas are being eroded. This situation was also evident in the southern Caribbean of Costa Rica, where its two marine protected areas showed significant processes of retreat of the shoreline, affecting the resources and services that these areas offer for the livelihood of local communities.

CONCLUSIONS

In the southern Caribbean of Costa Rica there are areas with accelerated coastal erosion, or "erosion hotspots," in which landscape transformations have taken place that can be evaluated in terms of changes in land covert. In the case of natural cover, erosion reported in these areas has caused losses of beaches, grasslands and coastal vegetation, and even of forest, while the area covered by the sea has increased, likewise effects on urban covert have been reported in Cieneguita and Manzanillo.

Changes in land cover for the Ciene-guita-Airport sector indicate an increase in urban coverage related to the construction of a boulevard and recreational infrastructure. These uses have increased the risk of coastal erosion and loss of public goods. Once again, a loss of natural covers such as

beaches, grasses and coastal vegetation in favor of the sea has taken place as the sea encroaches on the land.

In Westfalia, pastures which were close to the beach and the beaches themselves lost the greatest areas to the advancing sea, followed by low-density forest. However, the areas of some types of cover such as regenerating forest, coastal vegetation and bare land, are increasing as a result of the silting up of parts of the old river mouth.

In Bananito, the greatest changes in coverage were decreased areas of beach and coastal vegetation balanced by increased areas covered by the sea, and land denuded by the action of waves on the coast. Likewise, part of the regenerating vegetation on the sand bar that is growing at the river mouth is coastal vegetation.

In the Cahuita sector there has been a loss of high-density forest (which is not coastal vegetation) and a small area of low-density forest which has been replaced by the sea, as well as an increase in regenerating forest and a small area of beach where the coastline is advancing towards the sea (accretion). Regarding human use, there is a slight increase in residential infrastructure which has been affected by erosive processes that led to the relocation of trails and other infrastructure for tourist activity, leaving behind indications of their previous locations.

In the Manzanillo sector, the main change in coverage has been the loss of beaches to the sea, leading to an effort to increase the coverage of coastal vegetation on the coastline to protect the town from severe waves. Likewise, there has been a slight increase in residential infrastructure, a process that increases risks in the sector.

The sector at the mouth of the Sixaola River experienced a strong decrease in the area of beaches, and to a lesser degree of pasture with trees. In the first case this was due to the reduction of sandbanks on the right bank of the river and in the second case the change was due to an increase in low-density forest vegetation.

The effects of coastal erosion that occurred between 2005 and 2016, reported for critical points of coastal erosion in the southern Caribbean of Costa Rica, have produced changes in land cover. For the most part, beaches, pasture and coastal vegetation are the type of land cover most affected by encroachment of the sea. In the particular case of Punta Cahuita, high- and low-density forest vegetation is retreating in front of the sea despite being sheltered by a coral reef and being within a protected area.

ACKNOWLEDGMENTS

This work was undertaken within the framework of the research project: Project SIA 0096-15: Coastal erosion in the South Caribbean of Costa Rica: Ecosystem impact and social vulnerability, which was carried out between 2016 and 2019.

STATEMENT OF AUTHORS' CONTRIBUTIONS

The total percentage of contribution for the conceptualization, preparation and editing of this article was as follows: L.S.M. 50%; G.B.C. 50%.

DECLARATION OF DATA AVAILABILITY

The data supporting the results of this study will be made available by the corresponding authors [L.S.M. and G.B.C.] upon reasonable request.

REFERENCES

Arguedas, D. (March 20, 2017). Cieneguita teme que el mar le robe su nuevo rostro [Cieneguita fears that the sea will steal its new face]. Agencia de Noticias Inter Press Service (IPS). http://www.ipsnoticias.net/2017/03/comunidad-en-costa-rica-teme-que-el-mar-le-robe-su-nuevo-rostro/


Barragán, J. (2003). Medio ambiente y desarrollo en las áreas litorales [Environment and development in coastal areas]. Universidad de Cádiz, Servicio de publicaciones.

Barrantes, G., Valverde, J. F., Piedra, L., Quesada, A., Castillo, M. & Sandoval, L. (2018). Cambios en la línea de costa en playa Cieneguita [Changes in the coastline at Cieneguita beach, Limón]. In F. Diehl (Presidencia), 17° Congresso Latino-Americano de Ciências do Mar (pp. 1212-1214). Balneário Camboriú, Brasil: Associação Latino-Americana de Pesquisadores em Ciências do Mar.

Barrantes-Castillo, G., Arozarena-Llopis, I., Sandoval-Murillo, L. F., & Valverde-Calderón, J. F. (2020). Critical beaches due to coastal erosion in the Caribbean south of Costa Rica, during the period 2005-2016. *Revista Geográfica de América Central, 1*(64), 123-150. https://doi.org/10.15359/rgac.64-1.5

Bosque, D. (February 14, 2016a). Ministerio de Vivienda construyó millonario parque en zona de riesgo [The Ministry of Housing built a millionaire park in a risk area]. La nación. https://www.nacion.com/el-pais/infraestructura/ministerio-de-vivienda-construyo-millonario-parque-en-zona-de-riesgo/RSWSVN3X3FBABMEYALS7NJ4SOM/story/

Bosque, D. (February 14, 2016b). Mar se come poco a poco el barrio Cieneguita en Limón [The sea slowly devours the Cieneguita



- neighborhood in Limón]. La Nación. https://www.nacion.com/el-pais/mar-se-come-po-co-a-poco-el-barrio-cieneguita-en-limon/4QQBEPJUDVH6DDPKXSE3HSE6UI/story/
- Herrera, W. (1986). Clima de Costa Rica: Vegetación y clima de Costa Rica [Climate of Costa Rica: Vegetation and climate of Costa Rica]. EUNED.
- Instituto Meteorológico Nacional (IMN). (2017). Clima de Costa Rica: El clima y las regiones climáticas de Costa Rica [Climate of Costa Rica: The climate and climatic regions of Costa Rica]. Instituto Meteorológico Nacional. https://www.imn.ac.cr/documents/10179/31165/clima-regiones-climat. pdf/cb3b55c3-f358-495a-b66c-90e677e35f57
- La Nación. (November 10, 2010). Erosión en las playas de Costa Rica: Urge tomar medidas en la zona marítimo-terrestre debido al cambio climático [Erosion on the beaches of Costa Rica: It is urgent to take measures in the maritime-terrestrial zone due to climate change]. https://www.nacion.com/archivo/erosion-en-las-playas-de-costa-rica/OGE2TL4PL5GD5LSTGORQ5I37J4/story/
- Ley N° 6043. Sistema Costarricense de Información Jurídica, San José, Costa Rica [Law 6043. Costa Rican Legal Information System], March 2nd, 1977.
- Lizano, O. (2018). La dinámica de las corrientes marinas frente al Caribe de Costa Rica [The dynamics of ocean currents off the Caribbean coast of Costa Rica]. Ambientico, 265, 6-12. http://www.ambientico.una.ac.cr/pdfs/art/ambientico/265-6-12.pdf
- Lizano, O. G. (2013). Erosión en las playas de Costa Rica, incluyendo la Isla del Coco [Erosion on the beaches of Costa Rica, including Cocos Island]. InterSedes, 14(27). https://revistas.ucr.ac.cr/index.php/intersedes/article/view/10405
- Luijendijk, A., Hagenaars, G., Ranasinghe, R., Baart, F., Donchyts, G., & Aarninkhof, S. (2018). The State of the World's Beaches. *Scientific Reports*, 8(1), 6641. https://doi.org/10.1038/s41598-018-24630-6
- Mather, A. S. (1986). Land use. Longman.
- Merlotto, A., & Bértola, G. R. (2008). Evolución urbana y su influencia en la erosión costera en el balneario Parque Mar Chiquita, Argentina [Urban evolution and its influence on coastal

- erosion in the Parque Mar Chiquita resort, Argentina]. Papeles De Geografia, 47-48, 143-158. https://revistas.um.es/geografia/ article/view/41271
- Mora, C. (March 7, 2015). Cieneguita, barrio limonense, estrena nuevas canchas deportivas, parques y una ciclovía [Cieneguita, a neighborhood in Limon, opens new sports fields, parks and a bike path]. crhoy. com. https://archivo.crhoy.com/cieneguita-barrio-limonense-estrena-nuevas-canchas-deportivas-parques-y-una-ciclovia/nacionales/
- Morera, C. & Sandoval, L. (2013). Los procesos de fragmentación y la conectividad forestal en Costa Rica: Dos casos de estudios [Fragmentation processes and forest connectivity in Costa Rica: Two case studies]. In Geografia, Paisaje y Conservación. ECG UNA.
- Nene Preciado, A., González Sansón, G., Mendoza Cantú, M., & Silva Bátiz, F. (2017). Cambio de cobertura y uso de suelo en cuencas tropicales costeras del Pacifico Central Mexicano [Cover change and land use in tropical coastal basins of the Central Mexican Pacific]. Investigaciones Geográficas, 94. http://dx.doi.org/10.14350/rig.56770
- Pineda, N. & Principi, N. (2019). Análisis espacial de cambios de usos del suelo con sistemas de información geográfica [Spatial analysis of changes in land use with geographic information systems]. In G. Buzai et al. (comp.), Teoría y métodos de la geográfia cuantitativa. Libro 2: Por una geográfia empírica (pp. 75-95). Instituto de Investigaciones Geográficas Universidad Nacional de Luján. http://www.inigeo.unlu.edu.ar/?q=node/24
- Posada, B. O. & Henao, W. (2008). Diagnóstico de la erosión en la zona costera del Caribe colombiano [Diagnosis of erosion in the coastal zone of the Colombian Caribbean]. Editorial Ediprint. http://www.invemar.org.co/redcostera1/invemar/docs/605220080501_AErosionCaribeContinentalColombia.pdf
- Ramírez, Isabel. (2001). Cambios en las cubiertas del suelo en la Sierra de Angangueo, Michoacán y Estado de México, 1971-1994-2000 [Changes in land cover in the Sierra de Angangueo, Michoacán and the State of Mexico, 1971-1994-2000]. Investigaciones geográficas, 45, 39-55. http://www.scielo.



org.mx/scielo.php?script=sci_arttext&pi-d=S0188-46112001000200004&lng=es&tln-o=es

Richters, E. (1995). Manejo del uso de la tierra en América Central: Hacia el aprovechamiento sostenible del recurso tierra [Land use management in Central America: Towards sustainable use of land resources]. San José, Costa Rica: Instituto Interamericano de Cooperación para la Agricultura (IICA). http://books.google.co.cr/books?id=jP8zb7ClCMUC

Rujoiu-Mare, M.-R., & Mihai, B.-A. (2016). Mapping Land Cover Using Remote Sensing Data and GIS Techniques: A Case Study of Prahova Subcarpathians. *ECOSMART - Environment at Crossroads: Smart Approaches for a Sustainable Development*, 32, 244-255. https://doi.org/10.1016/j.proenv.2016.03.029

Silva, R., Martínez, L., Hesp, P. A., Catalan, P., Osorio, A., Martell, R., Fossati, M., Miot da Silva, G., Mariño-Tapia, I., Pereira, P., Cienguegos, R., Klein, A., & Govaere, G. (2014). Present and Future Challenges of Coastal Erosion in Latin America. *Journal of Coastal Research*, 71(sp1), 1-16. https://doi.org/10.2112/S171-001.1

Soto, M. (June 5, 2014). Mar arrebató 20 metros al Parque Nacional Cahuita en últimos 15 años [The sea stole 20 meters from Cahuita National Park in the last 15 years]. La Nación. https://www.nacion.com/ciencia/medio-ambiente/mar-arrebato-20-metros-alparque-nacional-cahuita-en-ultimos-15-anos/EHROZKTYYZHT5KK2LQ6UANREVY/story/

Vargas, G. (2006). Geografía de Costa Rica [Geography of Costa Rica]. EUNED. https://editorial.uned.ac.cr/book/U01589



Changes in land cover in coastal erosion hotspots in the southern Caribbean of Costa Rica during the period 2005-2017 (Luis Sandoval-Murillo • Gustavo Barrantes-Castillo) Uniciencia is protected by Attribution-NonCommercial-NoDerivs 3.0 Unported (CC BY-NC-ND 3.0)